Subantarctic Islands Marine Reserves Bill

Government Bill

As reported from the committee of the whole House

Key to symbols used in reprinted bill

As reported from the committee of the whole House

text inserted

text deleted

Hon Dr Nick Smith

Subantarctic Islands Marine Reserves Bill

Government Bill

Contents

		Page
1	Title	2
2	Commencement	2
3	Interpretation	2
4	Act binds the Crown	4
5	Moutere Mahue / Antipodes Island Marine Reserve created	3
6	Moutere Hauriri / Bounty Islands Marine Reserve created	3
7	Moutere Ihupuku / Campbell Island Marine Reserve created	3
8	Extension of Moutere Ihupuku / Campbell Island Marine Reserve	3
9	Effect of declaration of marine reserves	4
10	Naming of marine reserves	4
11	Rangers deemed to be appointed from New Zealand Defence Force	(
	Schedule 1 Indicative map of Moutere Mahue / Antipodes Island Marine Reserve	í
	Schedule 2 Indicative map of Moutere Hauriri / Bounty Islands Marine Reserve	8

Schedule 3 Indicative map of Moutere Ihupuku / Campbell Island Marine Reserve

The Parliament of New Zealand enacts as follows:

1 Title

This Act is the Subantarctic Islands Marine Reserves Act **2011**.

2 Commencement

5

20

This Act comes into force on the day after the date on which it receives the Royal assent 2 March 2014.

3 Interpretation

In this Act, unless the context requires another meaning,— **area** has the meaning given by section 2 of the Marine Reserves Act 1971

marine reserve has the meaning given by section 2 of the Marine Reserves Act 1971

Minister of Conservation means the Minister who, under the authority of a warrant or with the authority of the Prime Minister, is responsible for the administration of this Act

Minister for Primary Industries means the Minister who, under the authority of a warrant or with the authority of the Prime Minister, is responsible for the administration of the Fisheries Act 1996

ranger has the meaning given by section 2 of the Marine Reserves Act 1971.

4 Act binds the Crown

This Act binds the Crown.

5	Moutere Mahue /	Antipodes	Island	Marine	Reserve
	created				

- (1) The area comprising Section 1 on Survey Office plan SO 442747 is declared to be a marine reserve.
- (2) The marine reserve is named the Moutere Mahue / Antipodes 5 Island Marine Reserve.
- (3) For reference, the area declared to be a marine reserve is indicated on the map in **Schedule 1**, but the Survey Office plan overrides the map if they conflict.

6 Moutere Hauriri / Bounty Islands Marine Reserve created 10

- (1) The area comprising Section 1 on Survey Office plan SO 442748 is declared to be a marine reserve.
- (2) The marine reserve is named the Moutere Hauriri / Bounty Islands Marine Reserve.
- (3) For reference, the area declared to be a marine reserve is indicated on the map in **Schedule 2**, but the Survey Office plan overrides the map if they conflict.

7 Moutere Ihupuku / Campbell Island Marine Reserve created

- (1) The area comprising Section 1 on Survey Office plan SO 20 442749 is declared to be a marine reserve.
- (2) The marine reserve is named the Moutere Ihupuku / Campbell Island Marine Reserve.
- (3) For reference, the area declared to be a marine reserve is indicated on the map in **Schedule 3**, but the Survey Office plan 25 overrides the map if they conflict.

8 Extension of Moutere Ihupuku / Campbell Island Marine Reserve

- (1) The Department of Conservation must, in consultation with the Ministry for Primary Industries, commission an independent review of the Moutere Ihupuku / Campbell Island Marine Reserve.
- (1A) The review must—
 - (a) start on or after the third anniversary of the date of commencement of this Act; and

- (b) be completed before the fifth anniversary of the date of commencement of this Act
- (2) The review must consider whether the additional area described in **subsection (6)** should be included in the Moutere Ihupuku / Campbell Island Marine Reserve.
- (2A) In considering that matter, the review must take into account the following:
 - (a) the value of the additional area to a deepwater crab fishery:
 - (b) the impact of a deepwater crab fishery in the additional 10 area on the marine environment and ecosystems:

5

- (c) the biodiversity values in the additional area.
- (2B) The review must include consultation with relevant stakeholders.
- (2C) The Minister of Conservation must, as soon as practicable after 15 receiving the reviewer's report on the completed review, provide the report to the Minister for Primary Industries.
- (2D) The Ministers must consult each other about the report and, no later than 90 working days after receiving the report, the Minister for Primary Industries must provide to the Minister 20 of Conservation his or her response to the report.
- (3) The Minister of Conservation may recommend the making of an Order in Council under **subsection** (5) only with the agreement of the Minister for Primary Industries after **subsections** (1) to (2D) have been satisfied.
- (4) The recommendation (if any) must include the date to be appointed by the Order in Council, which must be no later than the sixth anniversary of the date of commencement of this Act.
- (5) The Governor-General may, by Order in Council made on the recommendation of the Minister of Conservation, appoint a 30 date for **subsections (6) to (8)** to take effect. Those subsections take effect only on and from the appointed date (if any).
- (6) The area comprising Section 2 on Survey Office plan SO 442749 is declared to be a marine reserve.
- (7) The area described in **subsection (6)**, together with the area described in **section 7(1)**, is named the Moutere Ihupuku / Campbell Island Marine Reserve.

For reference, the area declared to be a marine reserve is indi-

(8)

(0)	cated	I on the map in Schedule 3 , but the Survey Office plan rides the map if they conflict.	
9	A ma 8(6) cil m	et of declaration of marine reserves arine reserve declared by section 5(1), 6(1), 7(1), or is to be treated as if it were declared by an Order in Counade under section 4(1) of the Marine Reserves Act 1971 cordance with that Act.	5
10	Nam	ing of marine reserves	
(1)		name assigned to a marine reserve by section 5(2), 6(2),	10
	7(2),	or 8(7)—	
	(a)	is to be treated as if it had been assigned in accordance with subpart 3 of Part 2 of the NZGB Act; and	
	(b)	is therefore the official geographic name of the marine reserve under section 31 of the NZGB Act.	15
(2)	Thal		13
(2)		Minister of Conservation must give notice of the name in <i>Gazette</i> .	
(3)		Board must—	
(3)	(a)	give notice of the name only in accordance with section	
	(u)	21(2)(b) of the NZGB Act; and	20
	(b)	state in the notice the date on which the name took ef-	
		fect, which is the date on which the name was assigned by the relevant subsection of this Act.	
(4)		Minister of Conservation may alter the name of a marine	
		ve declared by this Act by giving notice of the name in <i>Gazette</i> , despite anything in the NZGB Act.	25
(5)		Board must then give notice of the name only in accordwith section 21(2)(b) of the NZGB Act.	
(6)	The	name of a marine reserve notified under subsection	
	(4)—	-	30
	(a)	is to be treated as if it had been altered in accordance with subpart 3 of Part 2 of the NZGB Act; and	
	(b)	is therefore the official geographic name of the marine reserve under section 31 of the NZGB Act.	
(7)	In th	is section,—	35
` ′			

(3)

Board means the New Zealand Geographic Board Ngā Pou Taunaha o Aotearoa continued by section 7 of the NZGB Act NZGB Act means the New Zealand Geographic Board (Ngā Pou Taunaha o Aotearoa) Act 2008.

11 Rangers deemed to be appointed from New Zealand **Defence Force**

5

An officer in command of a vessel or an aircraft of the New (1) Zealand Defence Force is deemed to be a ranger under the Marine Reserves Act 1971 as if he or she had been appointed in accordance with section 17 of that Act.

10

However, the officer may exercise the powers, and perform the (2) functions and duties, of a ranger only in respect of the marine reserves declared by this Act.

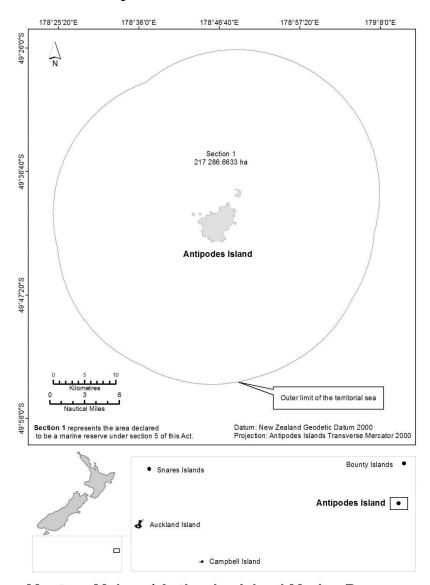
exercise those powers, or perform those functions or duties, to 15 any extent and for any period that the officer thinks necessary.

The officer may direct a person under his or her command to

(4) The person may follow the directions as if he or she were a ranger.

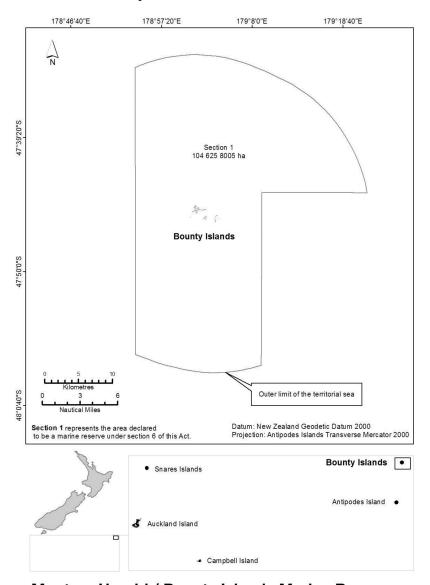
s 5

Schedule 1
Indicative map of Moutere Mahue /
Antipodes Island Marine Reserve



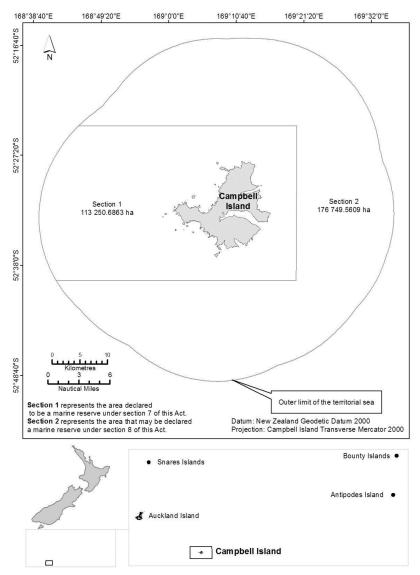
Moutere Mahue / Antipodes Island Marine Reserve

Schedule 2 s 6
Indicative map of Moutere Hauriri /
Bounty Islands Marine Reserve



Moutere Hauriri / Bounty Islands Marine Reserve

Schedule 3 ss 7, 8
Indicative map of Moutere Ihupuku /
Campbell Island Marine Reserve



Moutere Ihupuku / Campbell Island Marine Reserve

Legislative history

7 July 2011	Introduction (Bill 310–1)
4 December 2012	First reading and referral to Local Government and
	Environment Committee
4 June 2013	Reported from the Local Government and
	Environment Committee (Bill 310–2)
28 January 2014	Second reading
29 January 2014	Committee of the whole House (Bill 310–3)